

Flood Warning Program Automatic Alerts



#### TEXAS A&M GRILIFE RESEARCH

#### **Fort Cavazos**

- 6 Active United States Geological Survey (USGS) Gauges
- Data available to the public
- Subscribe to Automatic Alerts
  - email or text
  - All gauges in USA

A useful tool to help Commanders make informed decisions about crossing creeks during training maneuvers and other activity on Fort Cavazos.





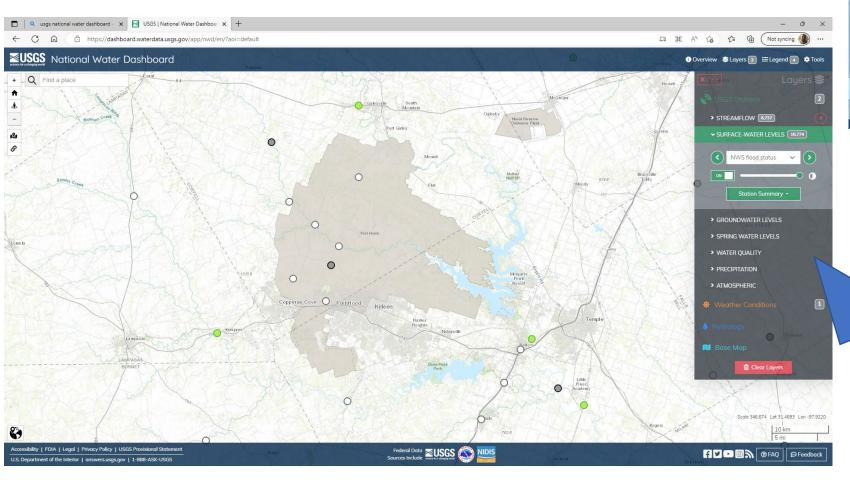


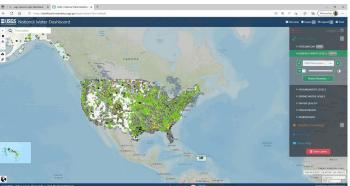




## National Water Dashboard















Turn Around, Don't Drown

Check that crossing point is Trafficable. Check TM for Fording capabilities of vehicles.

Set to bottom of TLWC







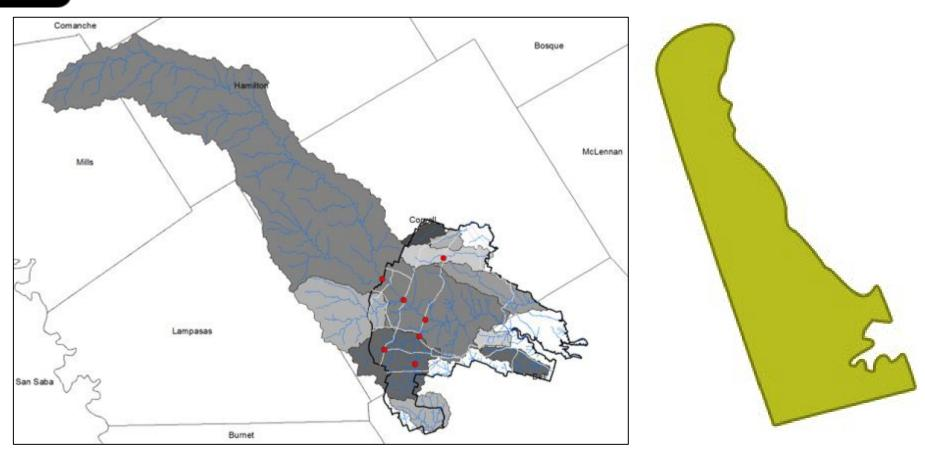


In 6 hours and only 6 inches of rainfall. After 2 ½ months on no rain.









The Watershed that flows through FCTX is the size of Delaware.

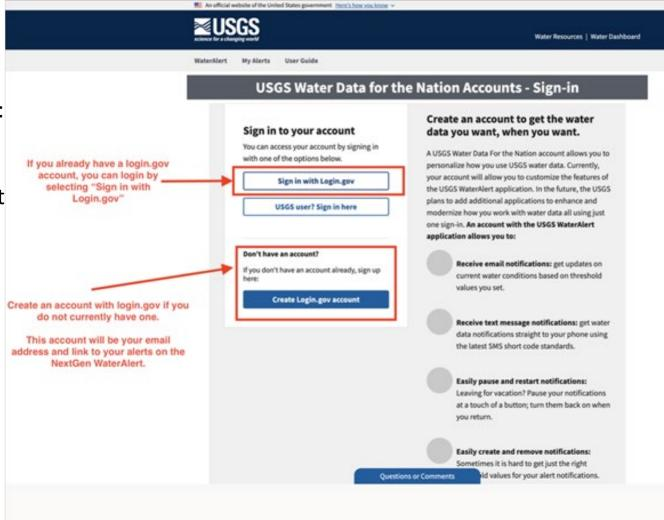




TEXAS A&M GRILIFE RESEARCH

To receive water alerts: You will have to set up a

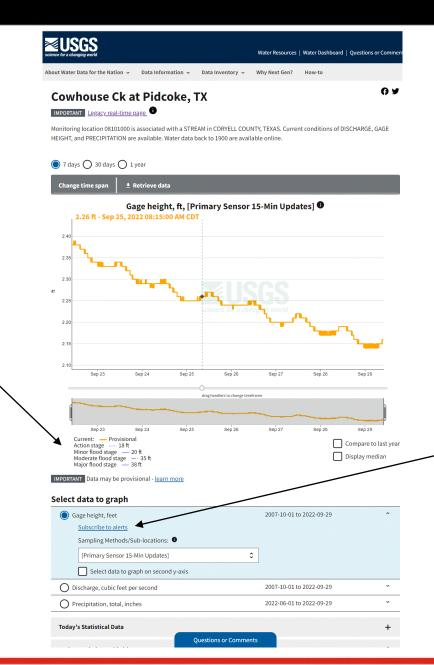
www.login.gov account
You will need an email,
and cell number.
You can use your CAC
card or make a
username and
password. Once set up
is complete do not log
out.







Hydrograph for gauge location The lines on graph are reference line for water depth Warning lines.





Click to subscribe



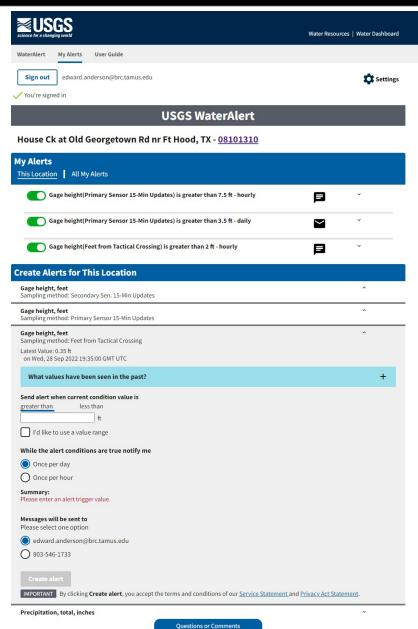


### USGS Water Alert Subscription Page



The subscribe page,
Notifications can be sent to
Cell phone or email.
Which gauge height, threshold
Conditions.

Once you submit you will get an Email, just reply. And you will get alerts.

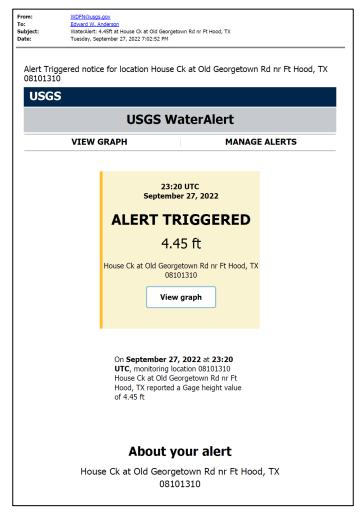




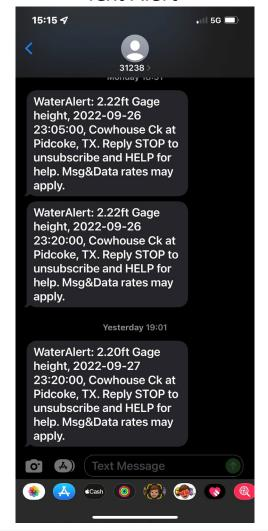




#### **Email Alerts**



#### Text Alert









## **Questions?**



# Giving leaders the tools and training to make safe, informed decisions

We have one-page hand out for you to take back to your units

